# **Bushwick:**A Neighborhood History and the Preservation Issues

Prepared for: Make the Road by Walking / Se Hace el Camino al Andar

Prepared by: Mark Davison, Shannon Haltiwanger, Keenan Hughes, Jennifer

Moon, Katie Nolan, Walter South, Ege Yildirim

Supervised by: Vicki Weiner



## Methodology

#### Bushwick has a diverse history

- How is the history of the neighborhood reflected in its buildings?
- Whose history are we preserving?

ewtown Greet

- What are the current community's perspectives on preservation?
- How does the condition of buildings affect our strategies?

#### Discovering that history through

- Site Surveys
- Documentary Research
- Community Outreach
- Analysis of Findings



### **Early Beginnings**




Source: H.S. Stiles



Source: H.R. Stiles

### **Growth of Bushwick**



Source: H.R. Stiles



Source: H.R. Stiles

First Wave of Immigration




Source: www.bklyn-genealogy-info.com

Developments in Transportation Infrastructure




Source: arrts-arrchives.com



Source: www.nycsubway.org

#### **Growth of Industries**



Source: www.beerhistory.com



Source: www.nyc.gov/html./hpd

### Second Wave of Immigration



Source: www.nypl.org/digital



Source: www.nypl.org/digital

Continued Development of Transportation and Amenities



Source: upload.wikimedia.org



Source: cinematreasures.org

#### Blows to Bushwick Industries




Source: www.sheppardsoftware.com/images



Source: www.hugosuboarchitects.com

#### **Breweries Close**



Source: New York Times



Source: www.baseball-fever.com

#### Blackout of 1977



Source: Jonathan Mahler



Source: www.time.com

### New Investments and Revitalization



Photo by Shannon Haltiwanger




Photo by www.nyhomes.org

The Changing Neighborhood



Photo by Elly Goetz



Source: www.metropoleparis.com

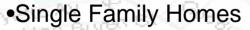
#### Ridgewood

#### Residential



Photo by Jennifer Moon

Wacon St



- •1 to 4 Family Rowhouses
- Multi-unit apartment buildings
- Public Housing

2002 CMARVOASTS



Photo by Shannon Haltiwanger

Ridgewood

#### Mixed Use

(c) 2002 CMARYSASTS



Photo by Katie Nolan



Photo by Katie Nolan

- •Knickerbocker, currently GNC on ground floor and 6 units on upper floors (1906)
- •Knickerbocker, currently Met Foodmarkets on ground floor, upper floors vacant (1910)

Macon St

Ridgewood

#### Industrial

(c) 2002 CMAF#@ASTS



Photo by Ege Yildirim



Photo by Keenan Hughes

- •Former William Ulmer brewery (1872), currently commercial and light manufacturing with artists' studios
- •Former Oakland Knitting Mills (c1910), one of the first "industrial loft" conversions

Macon St

#### Ridgewood

### Religious



Monme St Madison St

(c) 2002 CMARVOASTS

Photo by Mark Davison



Photo by Mark Davison

- Bushwick has over 100 churches
- •St. Barbara's Roman Catholic Church (1910), named after a brewer's daughter

wacon St

Ridgewood

### **Community Facilities**

wadison St

Catayette.

(c) 2002 CMARVOASTS



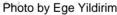




Photo by Keenan Hughes

- •Brooklyn Public Library, DeKalb Branch (1905)
- Grand Street Settlement Day Care Center, former Alhambra Theatre (1918)

Macon St

## **Present Values of the Community**





(c) 2002 CMARYSASTS

Photo by Ege Yildirim

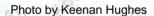


Photo by Katie Nolan

- Historic buildings like the Cook Mansion should be preserved
- The home is a meeting place for friends and family
- Maria Hernandez Park, train stations

## **Present Values of the Community**





Monme St. Madison St

(c) 2002 CMAPVOASTS



Photo by Ege Yildirim



Photo by Ege Yildirim

- Churches, local businesses on Knickerbocker and Myrtle, graffiti art
- Sense of community and the character of the neighborhood, identified with the vibrant street life on low-rise streets

Macon St

## Preservation Strategies and Tools

### **Existing Designated City Landmarks**



83rd Precinct Station House



**Brooklyn Public Library DeKalb Branch** 



**FDNY Squad Company 252** 



**PS 86** 

(c) 2002 CMAPPEASTS



Macon St

**PS 116** 



**Reformed Church of South Bushwick** 

Photos by Keenan Hughes, Ege Yildirim, Katie Nolan

## **Traditional Preservation Tools**

Ridgewood

### Example of Possible Buildings to be Protected



74 Cornelia St

(c) 2002 CMAR**VEAST**S

Photo by Shannon Haltiwanger



**Cook Mansion** 

Macon St

Photo by Ege Yildirim

- Local NYC Landmark Designation
- State and National Register Listing

## **Traditional Preservation Tools**

Ridgewood

### **Potential Historic Districts**



**Sunset Park** 

(c) 2002 CMAR/00515

Photo by Katie Nolan



**Bushwick** 

Photo by Walter South

National Historic District exists: Willoughby-Suydam HD (1983)

Macon St

•Historic District expansion possibility - eg. Sunset Park HD

## **Traditional Preservation Tools**

Ridgewood

### **Adaptive Reuse**

Pulaski S

Kosciusko St Lafavette Av



Source: www.forgotten-ny.com

Wacon St



Photo by Keenan Hughes

•Former RKO Vaudeville Theater

wadison St

Jefferson My

(c) 2002 CMAPPEASTS.

Current Acorn School for Social Justice

## **Non-Traditional Preservation Tools**

#### **Zoning Adjustments**

- Upzoning on main commercial avenues
- Contextual zoning on low-rise side streets

#### Community Empowerment for Preservation

- Organizing a neighborhood preservation association
- Community-based landmark and HD recommendations

#### Interpretation and Celebration of Bushwick History

- Cook Mansion as Bushwick History Museum
- Markers and Art installations

#### Leveraging Private Real Estate Development

Housing Trust model

(c) 2002 CMAPPEASTS

- Neighborhood Homes Program
- Funding options (government grants, tax credits, bank loan credits, private donors)



## Conclusion

Ridgewood

Preservation as a Positive Agent



Bushwick

Photo by: Mark Davison

- •Measures that improve the neighborhood for residents
- Supporting community pride, identity and ownership