# CYPRESS HILLS NEIGHBORHOOD STUDY PHASE I: PHYSICAL FABRIC PL653: LAND USE STUDIO SPRING 2007

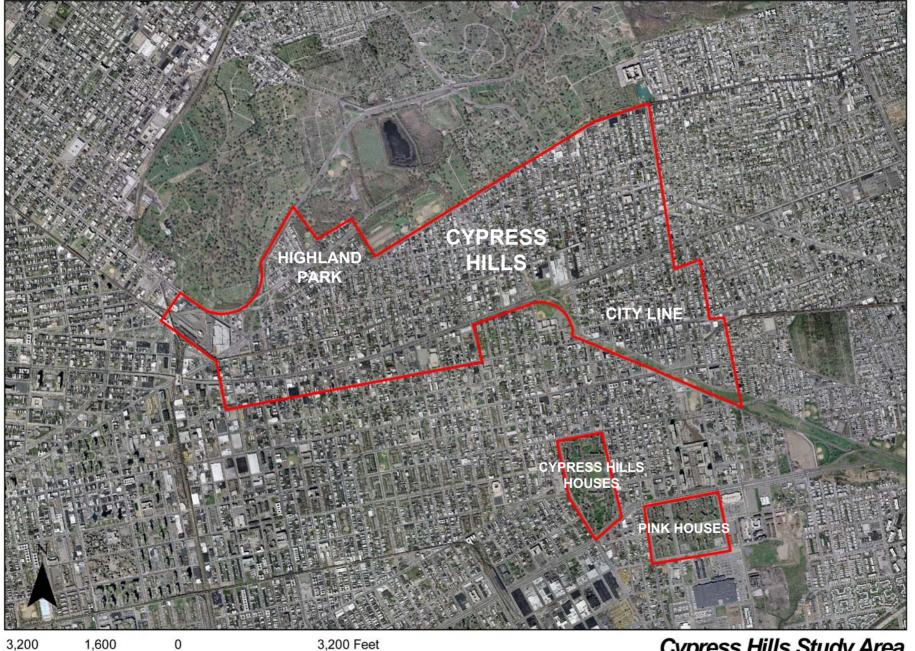
Ana Barretto Kokutona Kaijage Ege Yildirim

# I) Context



# I) Context

#### **Cypress Hills Aerial View**



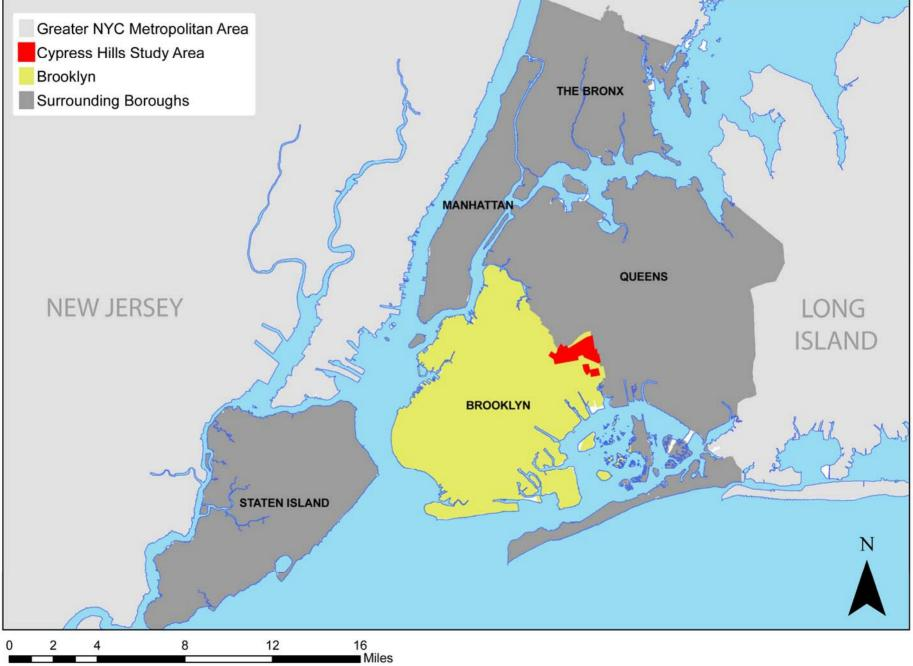
#### Cypress Hills Study Area

3,200 Feet

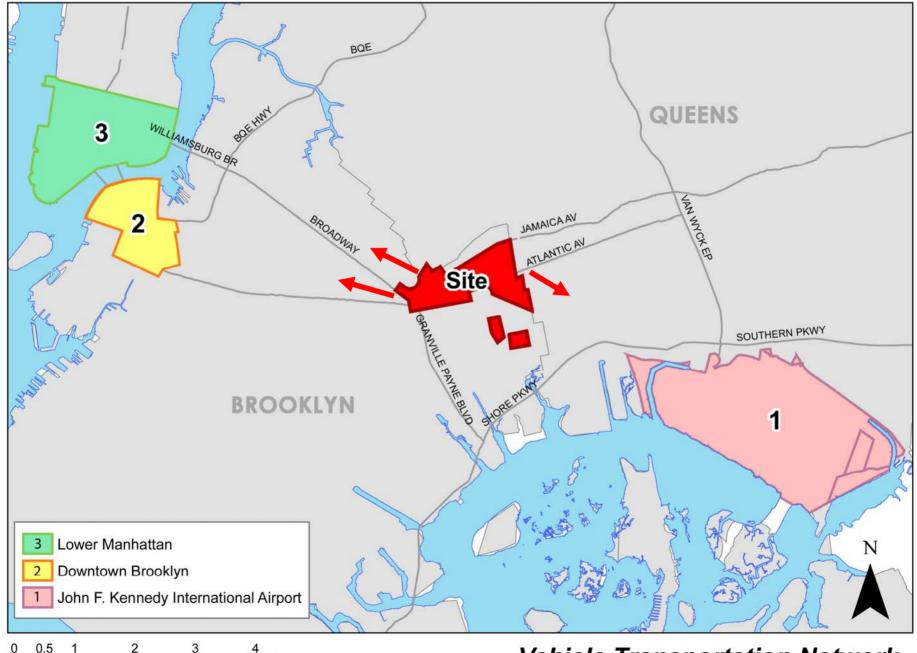
0

### I) Context

## **Cypress Hills in a Regional Context**



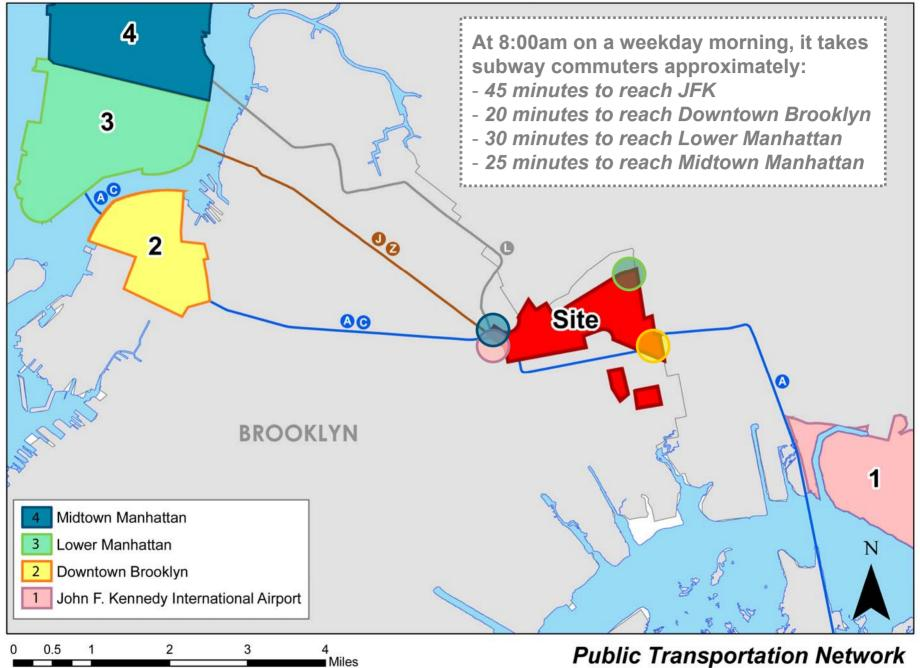
#### Proximity to JFK, Downtown Brooklyn and Lower Manhattan



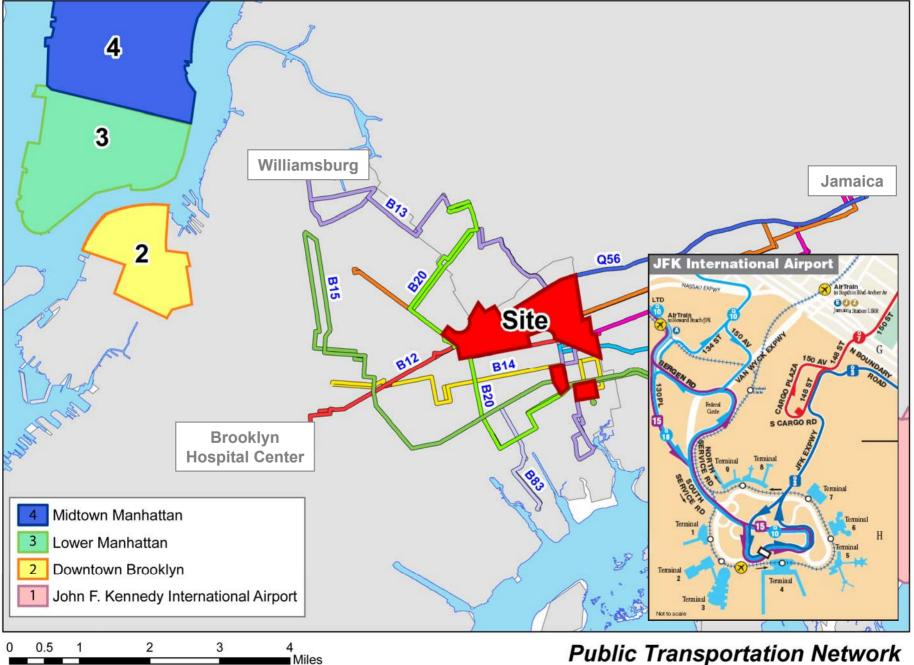
Miles


Vehicle Transportation Network

#### Proximity to JFK, Downtown Brooklyn and Manhattan



#### **Proximity to JFK, Downtown Brooklyn and Manhattan**



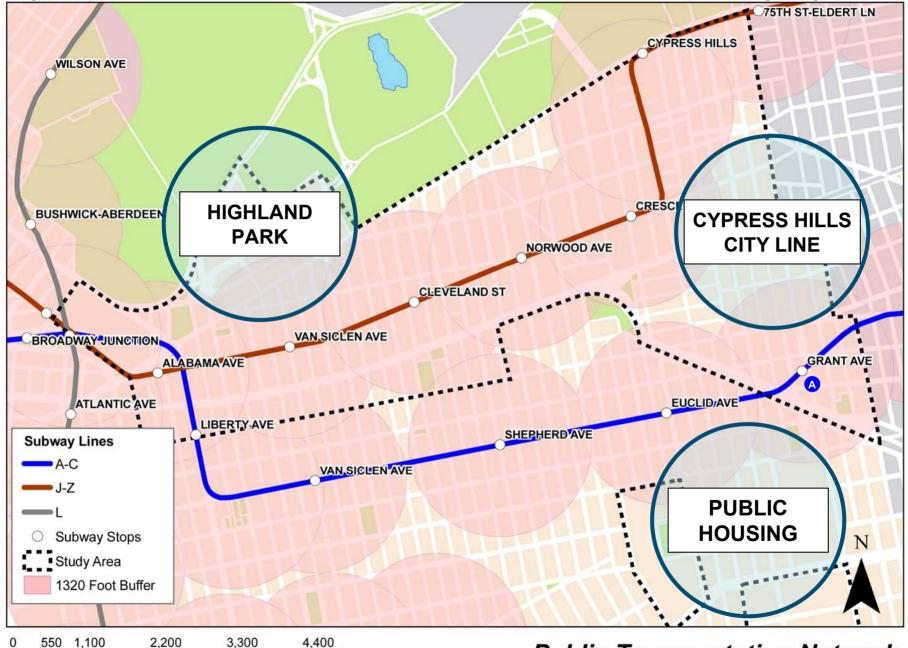


### **Subway System**



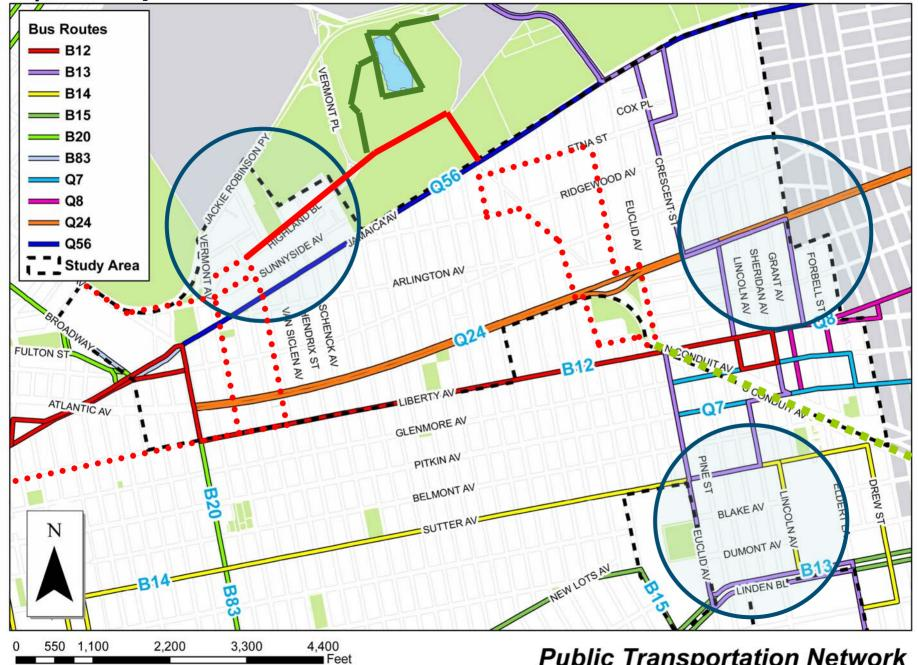
Feet


#### **Subway System**



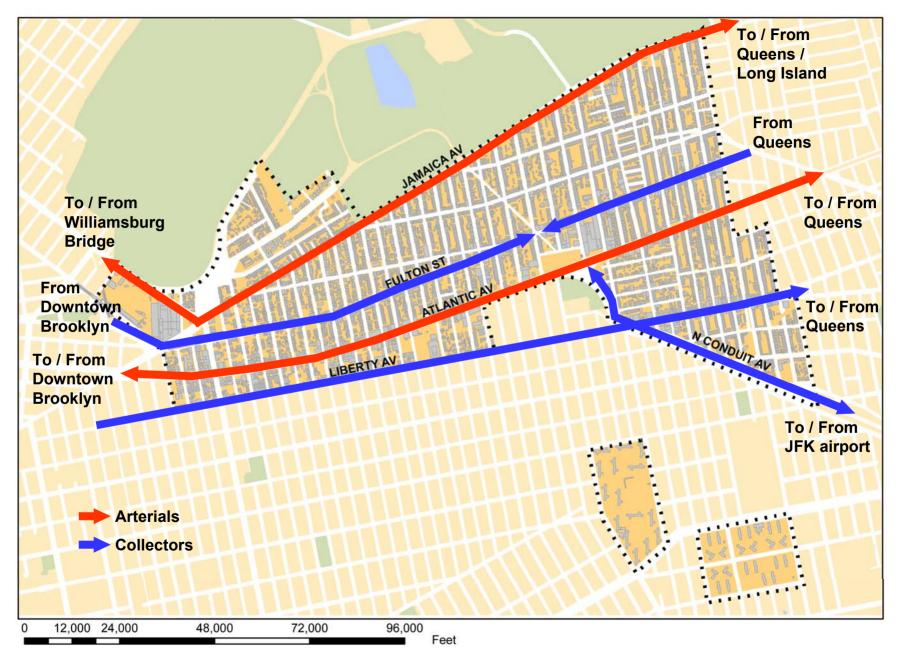
Feet

#### **Bus Routes**

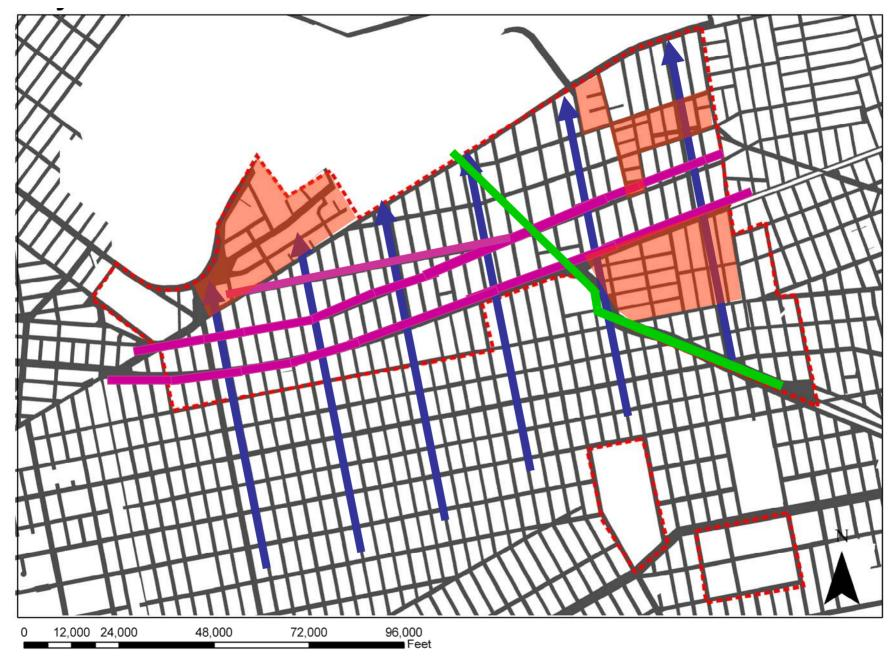




#### **Street and Block Network**



Grid




### **Figure Ground**



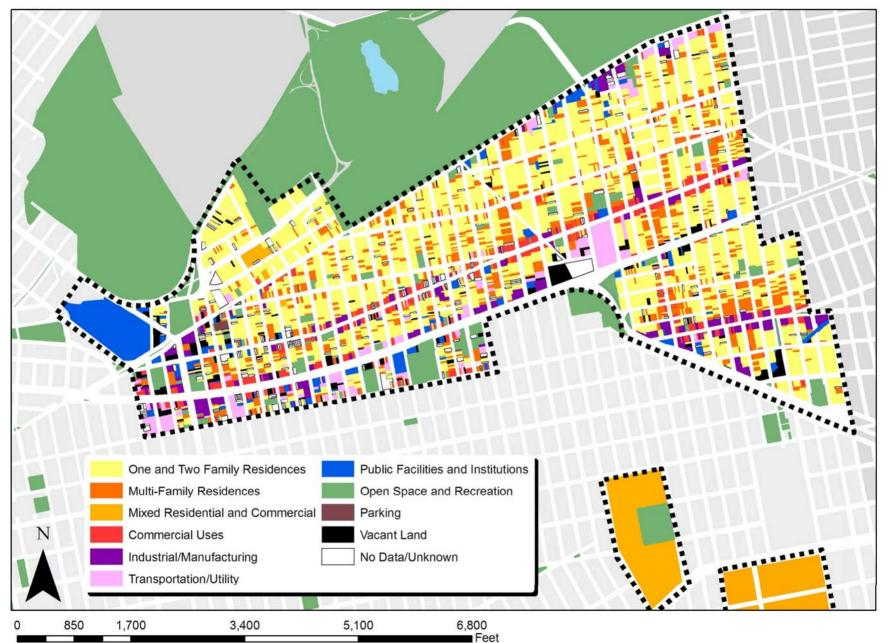


# IV) Land Use

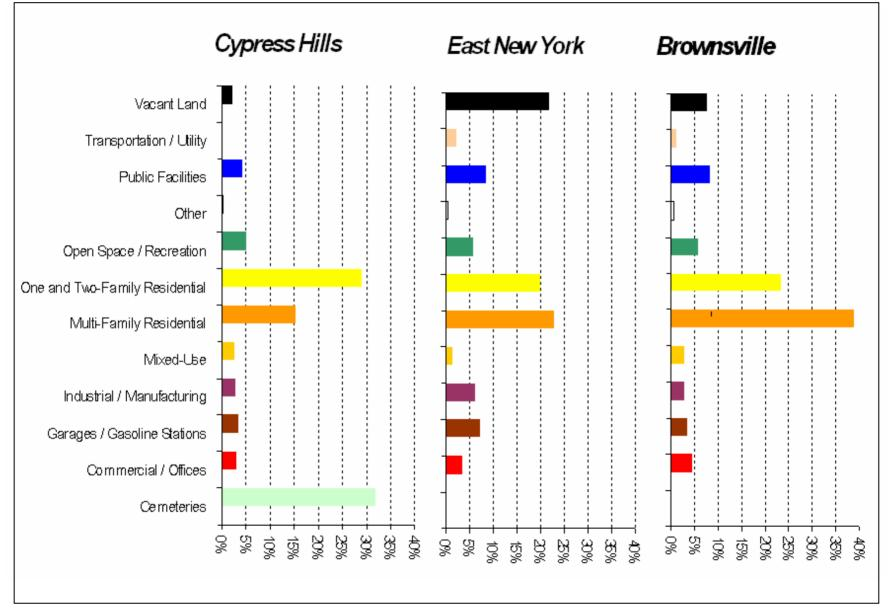


### IV) Land Use

#### Land Use Pattern



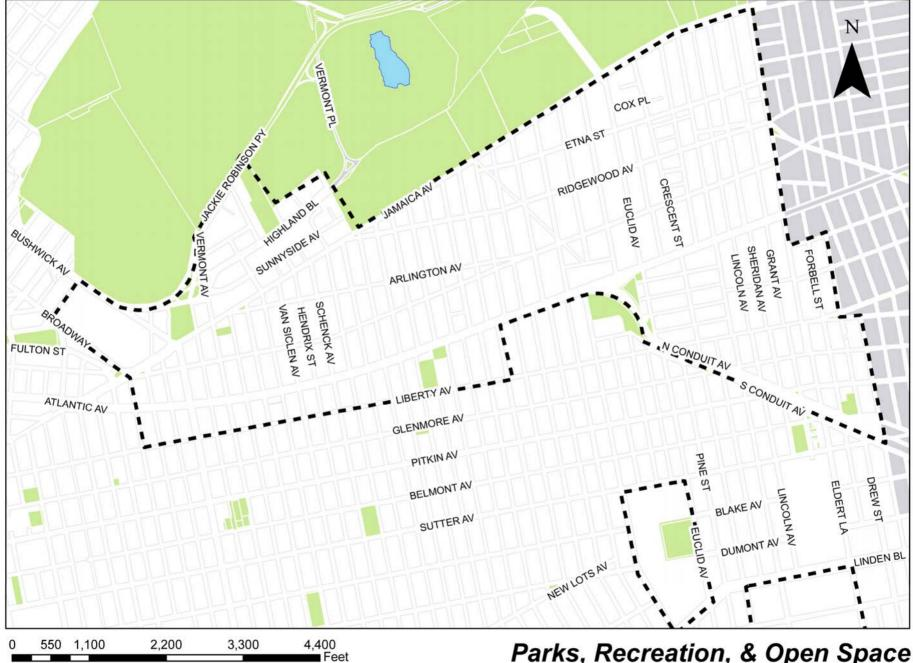
# IV) Land Use Comparison with other neighborhoods



Source: Primary Land Use Tax Lot Output (PLUTO), New York City Department of City Planning, 2004

#### IV) Land Use

#### **Open Space**



Parks, Recreation, & Open Space

#### **IV)** Land Use

#### **Open Space**



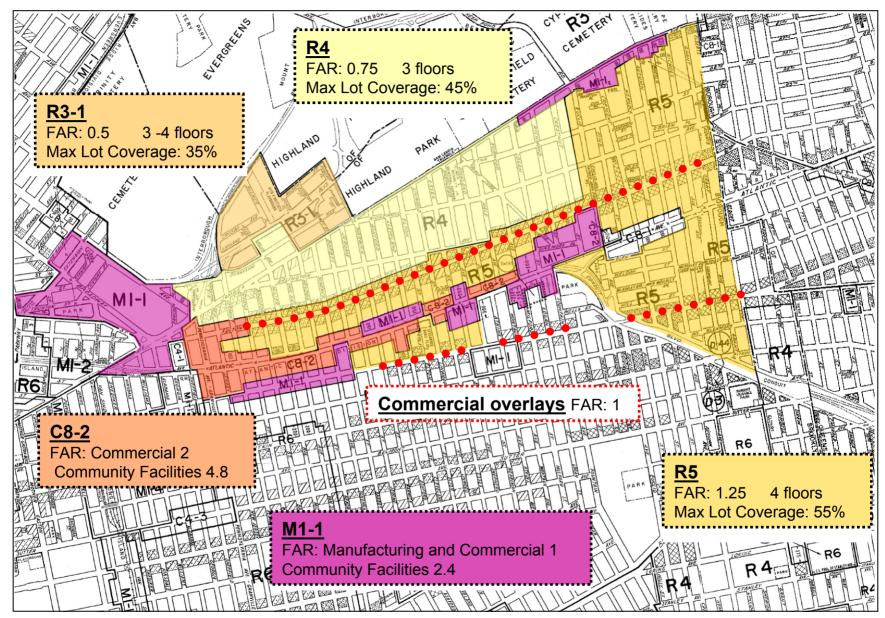
#### Parks, Recreation, & Open Space

# V) Regulatory Framework



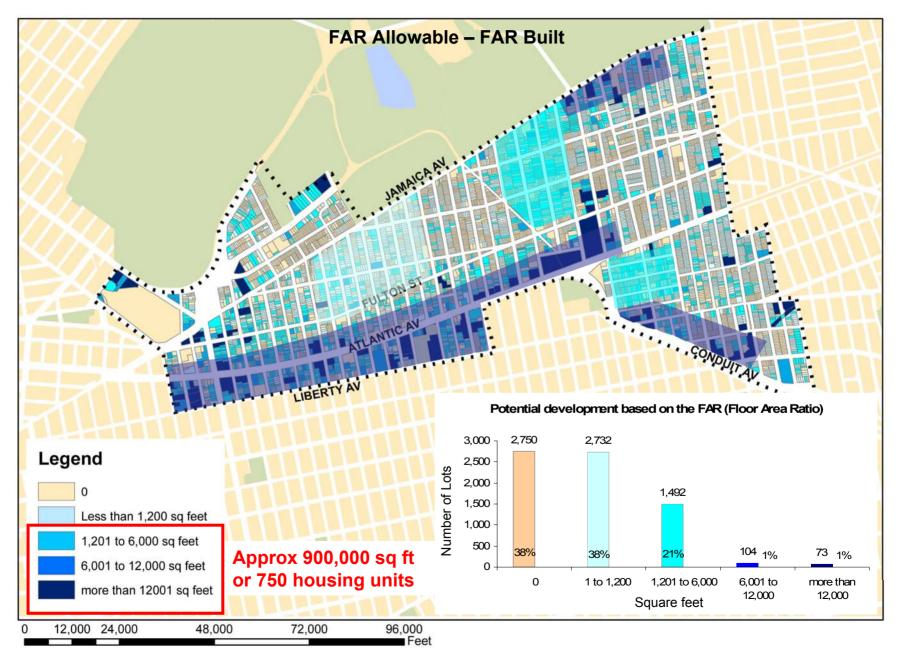
#### **V) Regulatory Framework**

# **Current Zoning**



### **V) Regulatory Framework**

#### **Potential Development**



### VI) Plan Analysis

Plans and Studies for Cypress Hills, 1966-2007

FULTON ST

ATLANTIC AV ATLANTIC AV

1966: Thabit- Vest Pocket Rehab. 1981, 1988: Hist-Distr. proposals 1988: CHLDC- Housing Plan 1990: RBA- Fulton Street 1995: DCP- ENY Land Disp.Pl. 2000-01: DCP- Greenway Plan 1990s-2000s: CHLDC: Housing Projects and Community Facilities S CONDUIT AV

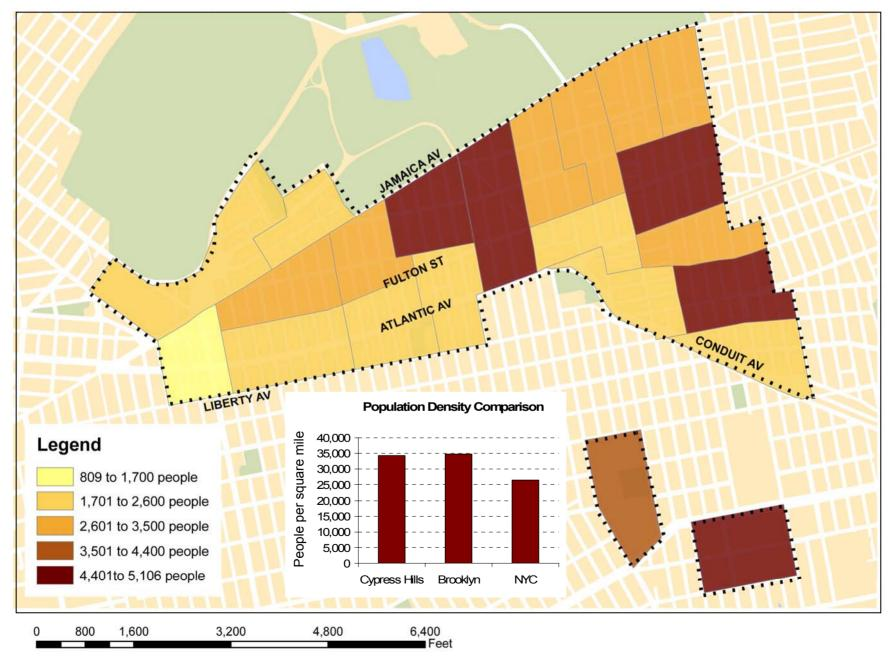
FULTON ST

# **VII) Height and Density**



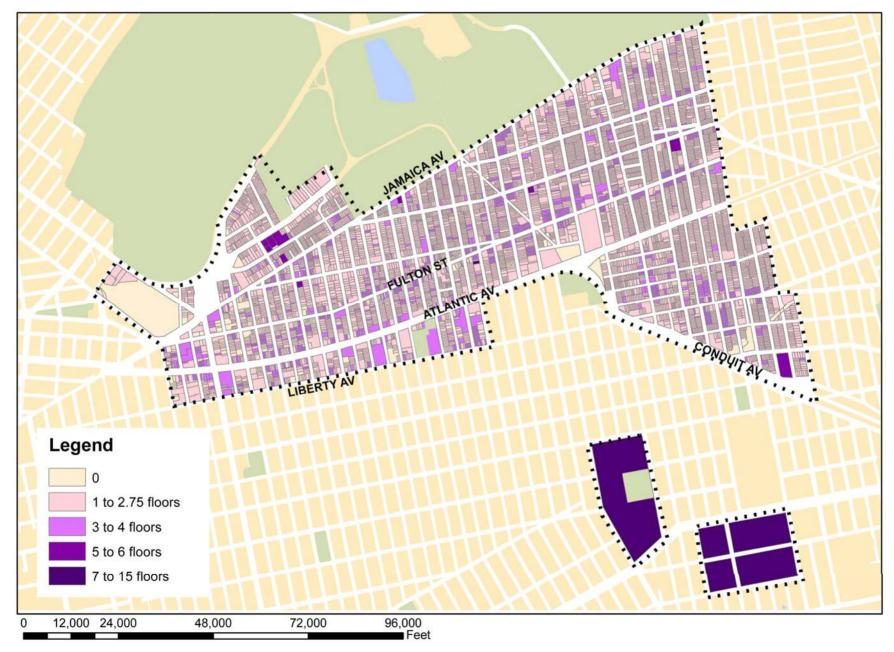
#### **VII) Height and Density**

#### **Population and Density**

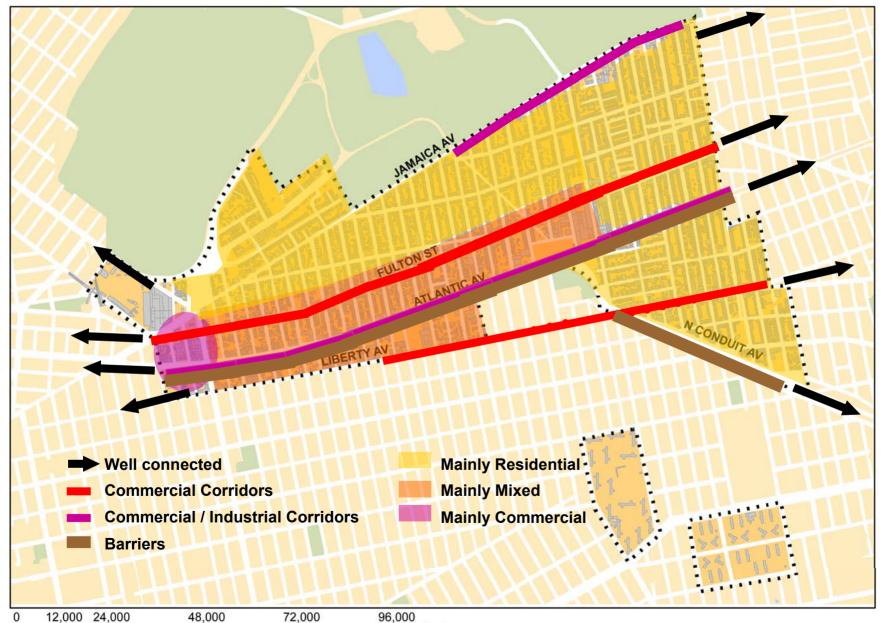


#### **VII) Height and Density**

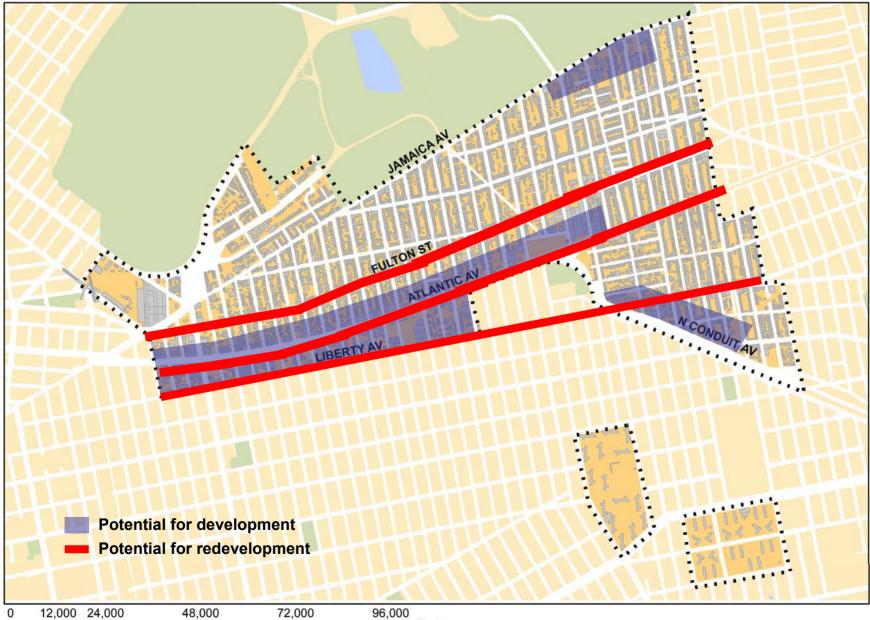
#### **Number of Floors**



#### **VIII) Neighborhood Character**



### **IX)** Opportunities



### X) Main Findings

Cypress Hills is well connected to the rest of the city

The residents have access in a walkable distance to open space

Low-rise consolidated neighborhood

Unavailability of vacant land

Potential for development along Atlantic Ave, Conduit Ave Liberty Ave and the east portion of Jamaica Ave

Atlantic Avenue and Conduit Ave are barriers

# CYPRESS HILLS NEIGHBORHOOD STUDY PHASE I: PHYSICAL FABRIC PL653: LAND USE STUDIO SPRING 2007

Ana Barretto Kokutona Kaijage Ege Yildirim